



JOHNSTON COUNTY LANDSCAPE ENHANCEMENT

LOCATION: I-95 AND US 70 INTERCHANGE TYPE OF WORK: LANDSCAPE ENHANCEMENT PLANTING

SUMMARY OF QUANTITIES

QTY.	UNIT	BOTANICAL NAME	COMMON NAME	SIZE	F
19	EA	Quercus 'Regal Prince'	Regal Prince Oak	2-1/2' Cal., 10-12'	
16	EA	llex x 'Nellie R Stevens'	Nellie R Stevens Holly	5-6'	
10	EA	Taxodium distichum	Bald Cypress	2' Cal., 8-10'	
35	EA	Cercis canadensis	Eastern Redbud	5-6'	
36	EA	Cornus florida 'Cherokee Princess'	White Flowering Dogwood	5-6'	
294	EA	Abelia x grandiflora 'Kaleidospoe'	Kaleidscope Abelia	24-30"	1
836	EA	Hemerocallis 'Hyperion'	Hyperion Daylily	15-18"	4
450	CY		Mulch		
10	M/G		Water		
1000	SY		Pre emergence Herbicidal		
1000	SY		Post emergence Herbicidal		
21	EA		Tree Removal		
2	LS		Plant Bed Removal		

\$\$\$\$\$\$\$\$\$ RNAME\$\$\$\$ RNAME\$\$\$\$ Enhancement

Landscape

I

Interchange

I-95

 $\underline{\mathcal{B}}$

02

US

PROJECT:

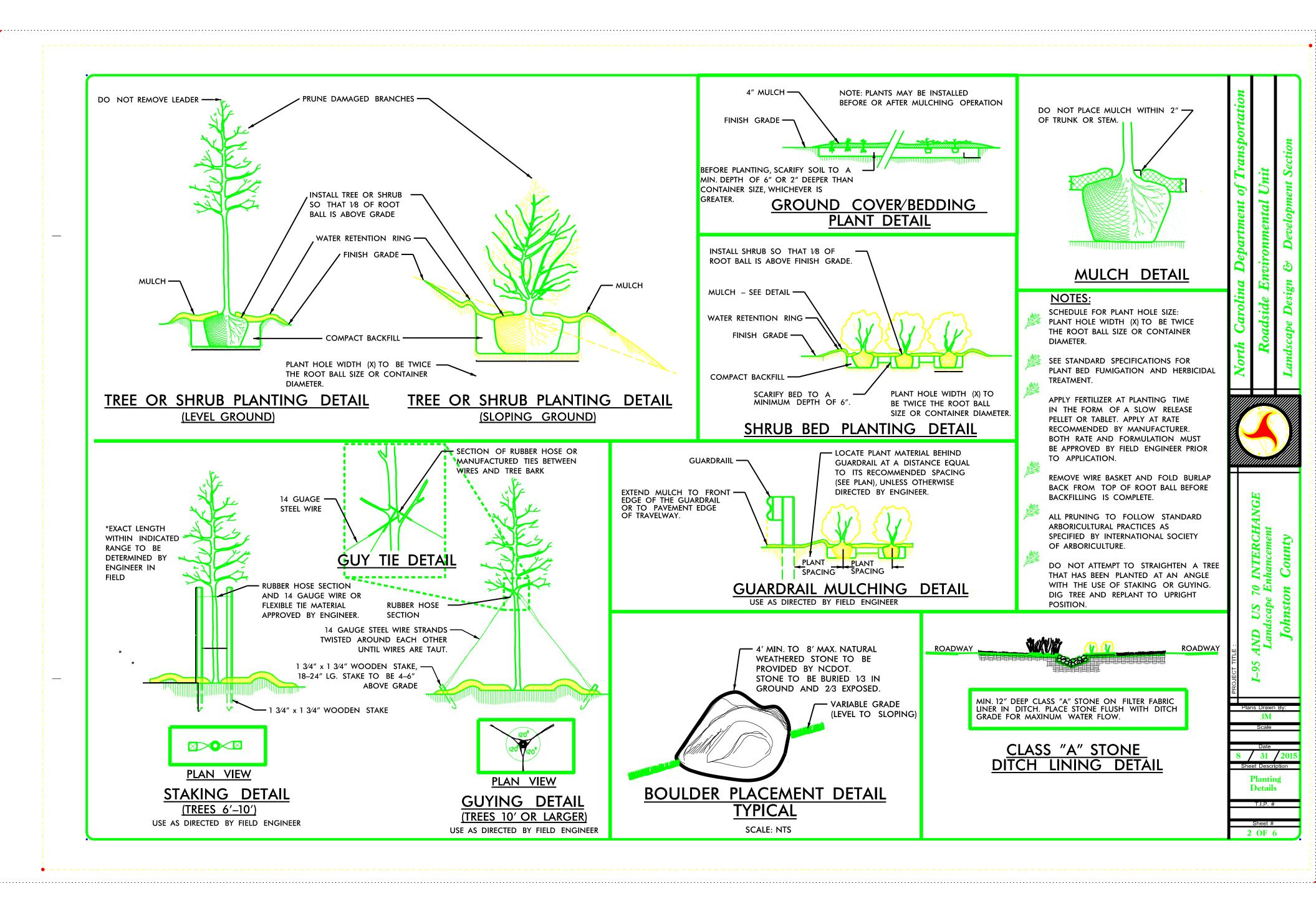


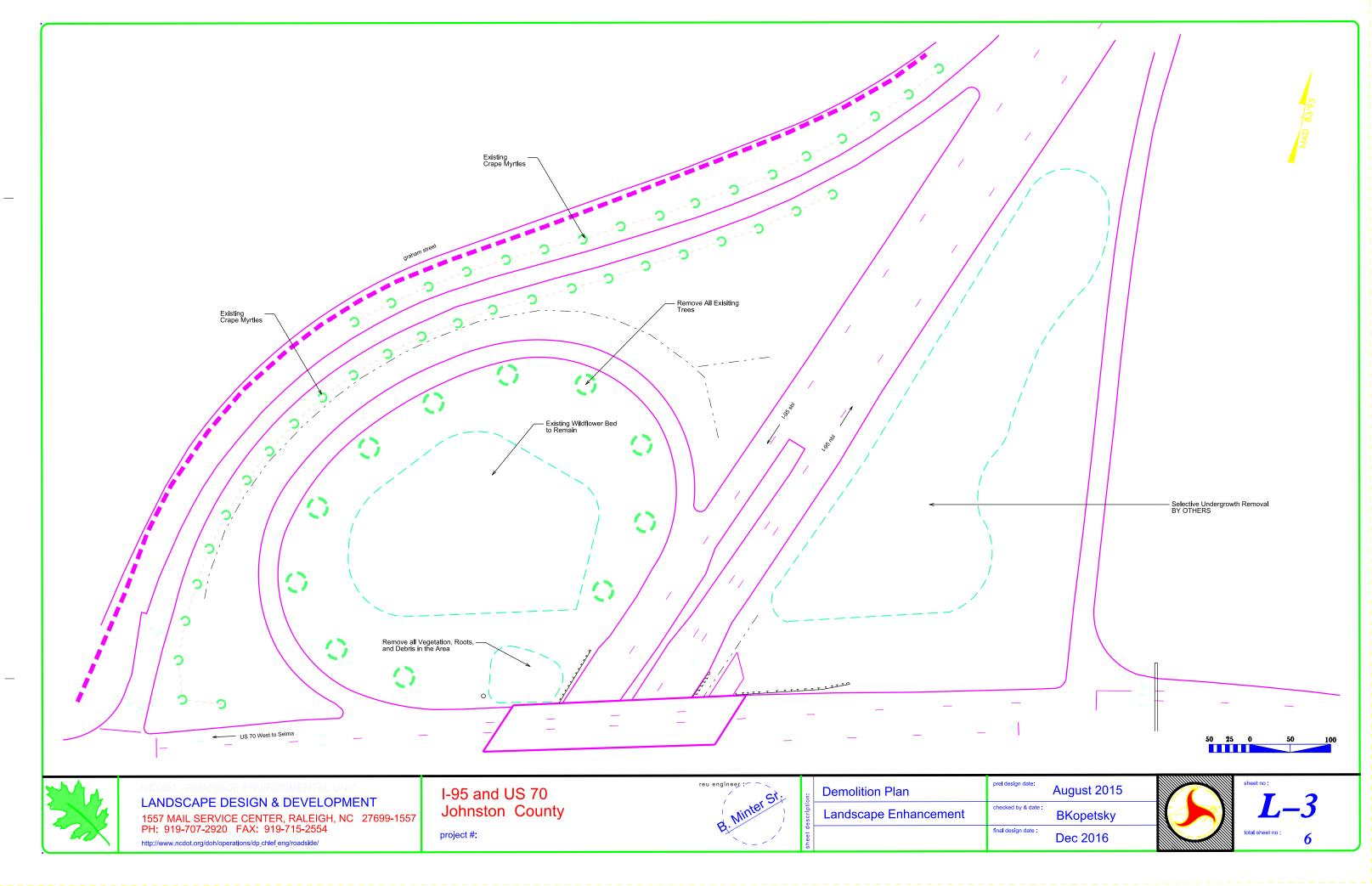
STATE OF NORTH CAROLINA DEPARTMENT OF TRANSPORTATION LOCATION:

TYPE of WORK: LANDSCAPE PLANTING

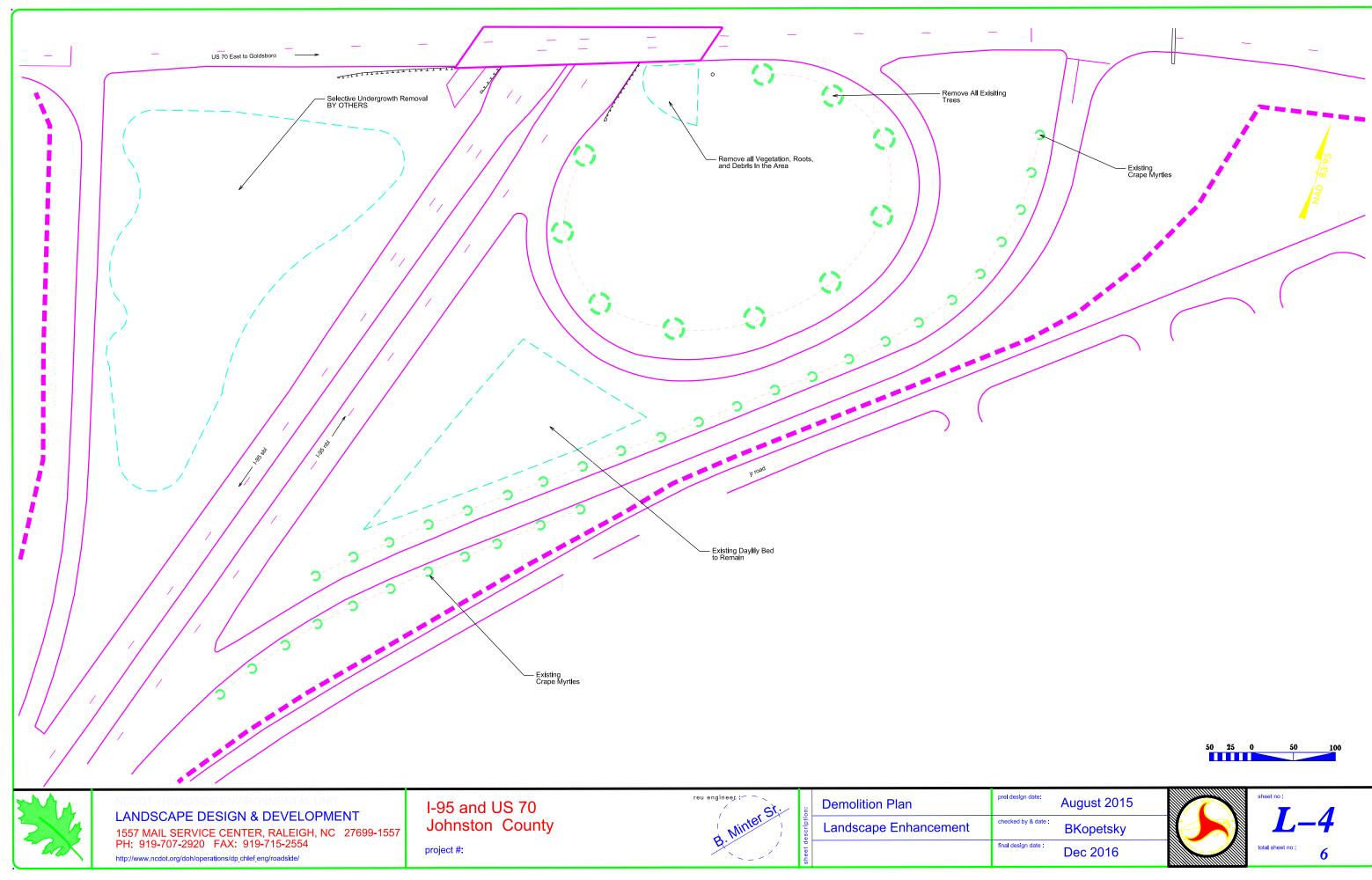
COUNTY: JOHNSTON COUNTY

TIP #	STATE PROJECT W B S #	SHEET #	SHEET # TOTAL
_		L 1	6
FED. PROJ. #	DESCRIPTION		DIVISION
-	ENHANCEM	ENT	4
County Line_ City or Town Li Exist. Right of W Prop. Right of W (By Othera) Prop Right of W. (By Contract) Exist. Control of A Property Line_ Easement Line_ Slope Stake Line_ Slope Stake Line_ Exist. Fence_ Prop. Woven Wire Prop. Chain Link Exist. Fence_ Prop. Chain Link Exist. Fence_ Prop. Chain Link Exist. Road Guardrail_ Survey Line_ Denotes Line Equ Bridge Culvert Railroad_ Woods_ Exist. Telephone I Prop. Power Pole Sanitary Sewer L Water Line_ Prop. Power Pole Sanitary Sewer L Water Line_ Picnic Shelter_ Regeneration_ Reforestation_ Reforestation_ L 1	ne. 'ay Line Marker ay Line Marker Access Line. Access Line. Access Line. Pence. Pence. ality. COF L SHEETS DESCRIPTION, LOC TING DETAILS MOLITION PLANS		
PREPARED BY: BM date: $8/20$			5
	REVISIONS		
DATE DI	ESCRIPTION		
2004 Americ	an Standard for Nu	rsery S	Stock
2012 NCDOT STANDARD SPECIFICATIONS			
NCDOT- RO LANDSCAPE D 1557	ADSIDE ENVIRONME ESIGN & DEVELOPMI MAIL SERVICE CEN	NTAL U ENT SE TER	CTION
	County Line. City or Town Li Exist. Right of W By Others) Prop. Right of W By Contract) Exist. Control of A Prop. Control of A Noods Exist. Power Pole Sanitary Sewer L Water Line Gas Line Prop. Power Pole Sanitary Sewer L Water Line Gas Line Prop. Power Pole Sanitary Sewer L Water Line Gas Line Prop. Power Pole Sanitary Sewer L Water Line Case Line Prop. Control L Case L	FED. PROJ. # DESCRIPTION - ENHANCEM County Line ENHANCEM County Line Exist Right of Way Line Marker Bxist Right of Way Line Marker Forper, Right of Way Line Marker Brop Right of Way Line Marker Forper, Right of Way Line Marker Brop Right of Way Line Marker Forper, Right of Access Line Prop. Control of Access Line Forper, Control of Access Line Prop. Control of Access Line Forper, Control of Access Line Slopo Stake Line Forper, Control of Access Line Prop. Control of Access Line Forper, Control of Access Line Slopo Stake Line Forper, Control of Access Line Prop. Control of Access Line Forper, Control of Access Line Bridge Forper, Control of Access Line Culvert Forper, Control of Access Line Reside Forper, Control of Access Line Prop. Poad Forper, Control of Access Line Guardrail Forper, Control of Access Line Survey Line Forper, Control of Access Line Prop. Poad Forper, Control of Access Line Bridge Forper, Control of Access Line Survey Line Forper, Control	- L 1 FED. PROJ. # DESCRIPTION - ENHANCEMENT CONVENTIONAL SYMBOLS County Line Exist. Right of Way Line Marker Bridt, Control of Access Line Prop. Right of Way Line Marker Browner Line Prop. Right of Marker Browner Line Exist. Control of Access Line Prop. Control of Access Line Prop. Control of Access Line Prop. Control of Access Line Image: Control of Access Line Browner Line Exist. Control of Access Line Prop. Control of Access Line Image: Control of Access Line Prop. Control of Access Line Image: Control of Access Line Bridge Image: Control of Access Line Prop. Control of Access Line Image: Control of Access Line Bridge Image: Control of Access Line Prop. Road Image: Control of Access Line Guardrail Image: Control of Access Line Prop. Prop. Road Image: Control of Access Line Bridge Culvert Bridge Image: Control of Access Line Prop. Prop. Pole Image: Control of Access Line Brit Contre



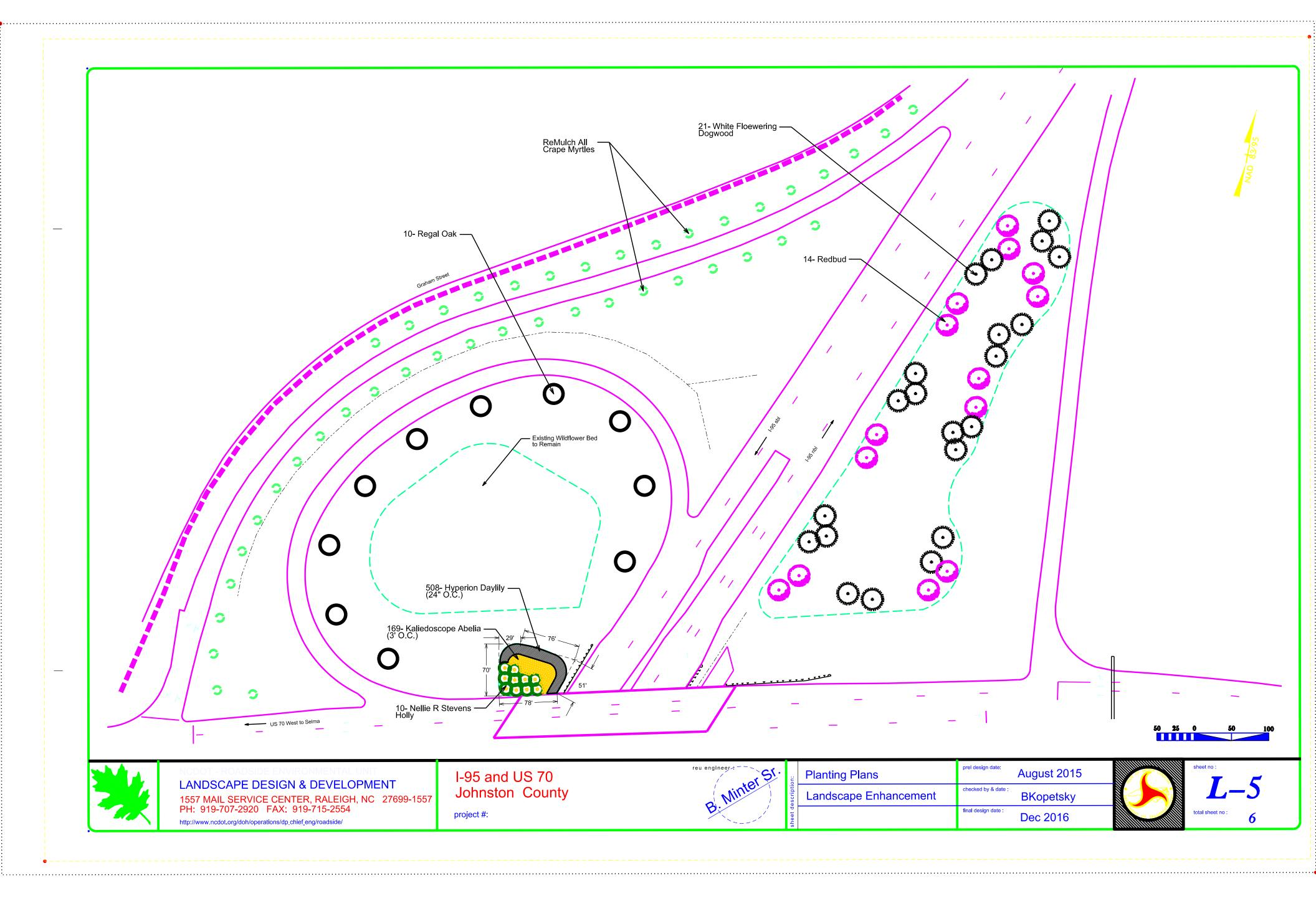


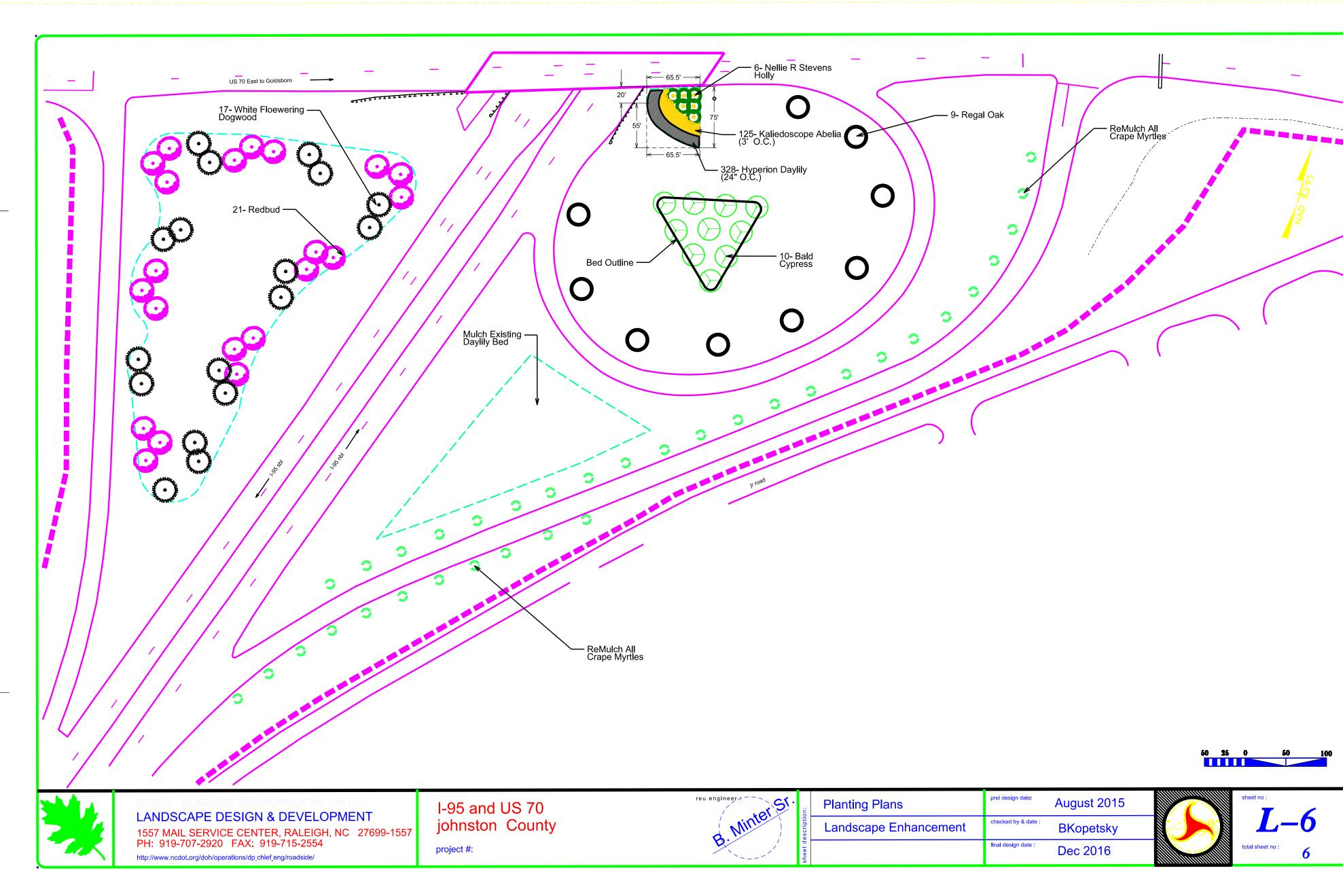






esign date:	August 2015	sheet no :
ed by & date :	BKopetsky	L -4
esign date :	Dec 2016	total sheet no : 6





.....

ie R Stevens	-	I 		
doscope Abelia O	9- Rega	3	ReMulch All Crape Myrtles	NAD 83.95
10- Bald Cypress))))	0		
00				